

Parcel Map Review Committee Staff Report

Meeting Date: January 14, 2021 Agenda Item: 7D

TENTATIVE PARCEL MAP CASE NUMBER: WTPM20-0016 - Silverado Eagle Canyon

BRIEF SUMMARY OF REQUEST: To merge two parcels and re-divide into 3 new parcels to

create 2 parcels and a common area parcel.

STAFF PLANNER: Chris Bronczyk, Planner

775.328.3612

cbronczyk@washoecounty.us

CASE DESCRIPTION

For hearing, discussion, and possible action to approve a second parcel map within 5 years to merge 2 parcels (±0.37 acres, ±0.22 acres) and re-divide into 3 parcels of ±0.19 acres (Lot 169-A) and ±0.35 acres (Lot 168-A), and a common area lot of ±0.04 acres (area C).

Silverado Eagle Applicant:

Canyon, LLC

Property Owner: Silverado Eagle

Canyon, LLC

1050 and 1054 Iron Location:

King Drive

APN: 532-324-05; 532-324-

06

Parcel Size: 0.37 acres: 0.22 acres Master Plan: Suburban Residential

(SR)

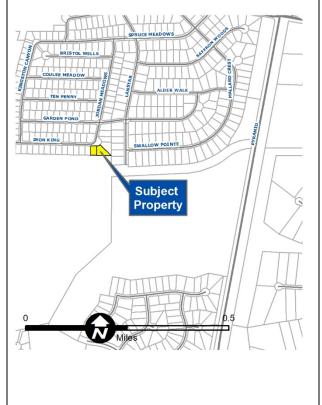
Regulatory Zone: **Medium Density**

Suburban (MDS)

Area Plan: Spanish Springs Citizen Advisory Board: Spanish Springs Authorized in Article **Development Code:** 606. Parcel Maps Commission District:

4 - Commissioner

Hartung



STAFF RECOMMENDATION

APPROVE WITH CONDITIONS **APPROVE**

DENY

POSSIBLE MOTION

I move that, after giving reasoned consideration to the information contained within the staff report and the information received during the public meeting, that the Washoe County Parcel Map Review Committee approve Parcel Map Case Number WTPM20-0016 for Silverado Eagle Canyon, LLC subject to the conditions of approval included as Exhibit A with the staff report, and make the determination that the following criteria is or will be adequately provided for pursuant to Washoe County Code, Section 110.606.30

(Motion with Findings on Page 8)

1001 E. Ninth St., Reno, NV 89512-2845 Telephone: 775.328.6100 - Fax: 775.328.6133 www.washoecounty.us/csd/planning_and_development

Staff Report Contents

Parcel Map	3
Tentative Parcel Map Evaluation	4
Spanish Springs Area Plan	5
Development Information	5
Reviewing Agencies	6
Recommendation	8
Motion	8
Appeal Process	
Exhibits Contents	
Conditions of Approval	Exhibit A
Washoe County Engineering Memo	Exhibit B
Washoe County Health District Memo	Exhibit C
Tract Map 5380	Exhibit D
Supplemental Information	Exhibit E

Project Application.....Exhibit F

Parcel Map

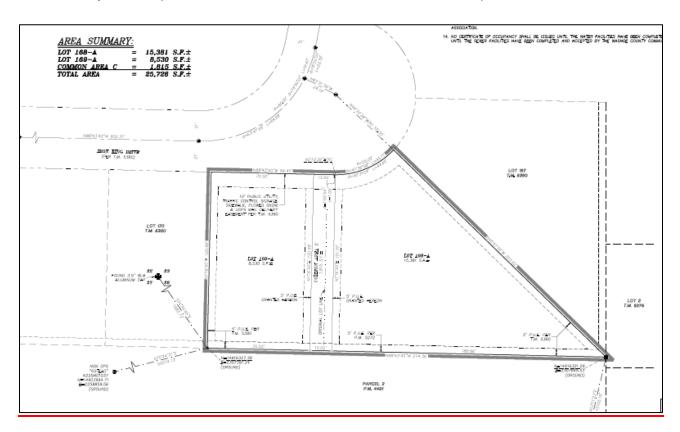
The purpose of a parcel map is to allow for the creation of subdivisions, merger and re-subdivision of existing lots, and common-interest communities consisting of four or fewer parcels pursuant to Washoe County Code Chapter 110, Article 606, *Parcel Maps*. A tentative parcel map must be submitted to the Planning and Building Division for the purpose of review prior to or concurrent with the final parcel map. Every tentative parcel map must be prepared by a professional land surveyor. The parcel map process exists to establish reasonable standards of design and procedures for subdividing in order to further the orderly layout and use of land and insure proper legal descriptions and monumenting of subdivided land. Additionally, the process helps to safeguard the public health, safety and general welfare by establishing minimum standards of design and development for any land division platted in the unincorporated area of Washoe County. If the Washoe County Parcel Map Review Committee grants an approval of the tentative parcel map, that approval is subject to conditions of approval. Conditions of approval are requirements that may need to be completed during different stages of the proposed project. Those stages are typically:

- Prior to recordation of a final map.
- Prior to obtaining a final inspection and/or a certificate of occupancy on a structure.
- Prior to the issuance of a business license or other permits/licenses.
- Some conditions of approval are referred to as "operational conditions." These conditions must be continually complied with for the life of the project.

Within 22 months from the date of approval of the tentative parcel map, the applicant must file a final parcel map along with any required supporting materials with the Planning and Building Division and the County Engineer showing that all conditions imposed by the Washoe County Parcel Map Review Committee have been met. Approval or conditional approval of a tentative parcel map imposes no obligation on the part of the Director of the Planning and Building Division or the Washoe County Board of County Commissioners to approve the final parcel map or to accept any public dedication shown on the tentative or final parcel map. Failure to submit a complete final parcel map and pay the required fees within the two year time period shall cease any further action on the map and shall render the tentative parcel map as expired.

The conditions of approval for Tentative Parcel Map Case Number WTPM20-0016 are attached to this staff report and will be included with the action order if approved by the Parcel Map Review Committee.

The subject property has a regulatory zone of Medium Density Suburban (MDS). The request is to merge 2 lots, and re-divide to create 3 total lots; 2 residential lots and a common open space lot. The sizes of the newly created lots will consist of ±0.19 acres (Lot 169-A) and ±0.35 acres (Lot 168-A), and a common open space development area lot of ±0.04 acres (area C) which will be dedicated to the Eagle Canyon Ranch Homeowners Association and used for maintenance access to the North Spanish Springs Detention Facility. The proposed parcel map conforms to lot size and width requirements for MDS. The maximum density allowed with MDS is 3 dwellings per acre. The required setbacks for MDS are 20 feet in the front and rear yard setback, and 8 feet for the side yard setback.



Site Plan

Tentative Parcel Map Evaluation

Regulatory Zone: Medium Density Suburban (MDS)

Maximum Lot Potential: 3

Number of Lots on Parcel Map: 3

Minimum Lot Size Required: Article 406 requires that Medium Density Suburban lots be a

minimum of 12,000 square feet. However, this parcel map is part of a previously approved tentative subdivision map – TM13-0002. The approved lot sizes ranged from 8,510

square feet to 37,591 square feet.

Minimum Lot Size on Parcel Map: 8,530 square feet

Minimum Lot Width Required: This parcel map is part of a previously approved tentative

subdivision map - TM13-0002. The subdivision map allows

varying the lot widths.

Minimum Lot Width on Parcel Map: 44.65 feet

The tentative parcel map meets all minimum requirements for the *Medium Density Suburban* regulatory zone.

Development Suitability Constraints: The Spanish Springs Development Suitability Map, a part of

the Spanish Springs Area Plan, identifies the subject parcel within a 1% FEMA Flood Hazard. The parcels are also

located on flat area, and are suitable for development.

Hydrographic Basin:

The subject parcels are within the Spanish Springs Valley Hydrographic Basin.

The subject parcels are inside the Truckee Meadows Service Area (TMSA).

The proposed subdivision is a second or subsequent division of a parcel map approved within the last five years.

Spanish Springs Area Plan

The subject parcels are located within the Spanish Springs Area Plan. The following are the pertinent policies from the Area Plan:

Relevant Area Plan Policies Reviewed

Policy	Brief Policy Description	Complies	Condition of Approval
SS 1.2	The Policy Growth Level for the Spanish Springs Suburban Character Management Area is 1,500 new residential units of land use capacity.	Yes	NA
SS 16.1	Whenever applicable, all development within the Spanish Springs Suburban Character Management Area will connect to a community sewer service.	Yes	NA

Development Information

The subject parcels are part of a previously approved Tentative Subdivision Map – TM13-002. At the request of Washoe County Engineering, a parcel map was submitted to Washoe County Planning to merge 2 existing parcels, and re-divide into 3 parcels, 2 for residential use, and a common area lot to allow for a point of access to the North Spanish Springs Detention Facility (APN: 532-020-04) for maintenance purposes. The applicant states that the original access to the northern and western maintenance access road was planned to connect to Lanstar Drive just north of the inlet channel to the east of the basin but is now too expensive to construct at this time. The parcel will remain under control of the Eagle Canyon Ranch Homeowners Association for continued maintenance purposes, but Washoe County will be granted an access and maintenance easement. The final map was approved on June 30, 2020; and therefore, this is a second subsequent parcel map. Accordingly, subdivision requirements will be required.

Per 606.30(d): Notice of Property Owners by Mail of Submittal of Tentative Parcel Map (Second or Subsequent Tentative Parcel Maps): If the application for a tentative parcel map is for the subdividing of a lot or lots created within five (5) years of the recording of a map creating the original parcel, notice shall be provided to the following persons within ten (10) days of the meeting of the Parcel Map Review Committee, setting forth the time, place, purpose of hearing, and map or physical description of the land involved:

- 1. All owners of real property that are the subject of the tentative parcel map application;
- 2. Advisory boards created by the Board of County Commissioners for the area in which the property that is the subject of the tentative parcel map application is located;
- 3. All owners of real property within five hundred (500) feet of the property which is the subject of the tentative parcel map application;
- 4. All tenants of any mobile home or manufactured home park that is located within five hundred (500) feet of the property which is the subject of the tentative subdivision map application; and

5. All General Improvement Districts (GID) for the area in which the property that is the subject of the tentative parcel map application is located

<u>Staff Comment:</u> Noticing was sent to 44 unique property owners within 800 feet of the parcels subject to the proposed parcel map application.

Reviewing Agencies

The following agencies received a copy of the project application for review and evaluation:

Agency	Sent to Review	Responded	Provided Conditions	Contact
Washoe County Building and Safety	×			
Washoe County Parks and Open Spaces	\boxtimes	×		Sophia Kirschenman – Parks Planner skirschenman@washoecounty.us
Washoe County Water Rights	\boxtimes	×		Vahid Behmaram – Water Rights Manager vbehmaram@washoecounty.us
Washoe County Engineering	\boxtimes			Wayne Handrock – County Surveyor – whandrock@washoecounty.us
WCHD – Environmental Health	\boxtimes	\boxtimes		James English – EHS Supervisor jenglish@washoecounty.us
WCHD- EMS	\boxtimes			
WCHD – Air Quality				Genine Rosa – Environmental Engineer – grosa@washoecounty.us
RTC Washoe	\boxtimes			
Washoe Storey Conservation District	×			

All conditions required by the contacted agencies can be found in Exhibit A, Conditions of Approval.

Staff Comment on Required Findings

WCC Section 110.606.30 (i) requires that all of the following findings be made to the satisfaction of the Washoe County Parcel Map Review Committee before granting approval of the request. Staff has completed an analysis of the application and has determined that the proposal is in compliance with the required findings as follows.

- 1) General improvement considerations for all parcel maps including, but not limited to:
 - a) Environmental and health laws and regulations concerning water and air pollution, the disposal of solid waste, facilities to supply water, community or public sewage disposal and, where applicable, individual systems for sewage disposal.
 - <u>Staff Comment</u>: The application was routed to the Washoe County Health District and Washoe County Water Rights Coordinator. Environmental Health provided conditions of approval regarding municipal connections and future review. The Water Rights coordinator provided no conditions.
 - b) The availability of water which meets applicable health standards and is sufficient for the reasonably foreseeable needs of the subdivision.
 - <u>Staff Comment</u>: The parcels are part of a larger tentative subdivision map which will be served by municipal sewer and water.

- c) The availability and accessibility of utilities.
 - <u>Staff Comment</u>. The parcels will be served by municipal sewer and water.
- d) The availability and accessibility of public services such as schools, police and fire protection, transportation, recreation and parks.
 - <u>Staff Comment</u>. The proposed application will only create 3 parcels. The impact of these 3 parcels are considered minimal.
- e) Conformity with the zoning ordinances and master plan.
 - <u>Staff Comment</u>: Staff reviewed the application against the Development Code as outlined in the Tentative Parcel Map evaluation above. Staff also reviewed the application against Spanish Springs Area plan policies SS 1.2 and SS 16.1 as outlined above.
- f) General conformity with the governing body's master plan of streets and highways.
 - <u>Staff Comment</u>. The proposed application is in conformity with the master plan's streets and highways. It specifically advances Spanish Springs Area Plan Goal Eleven by providing an access easement that connects to the North Spanish Springs Detention Facility for maintenance purposes.
- g) The effect of the proposed subdivision on existing public streets and the need for new streets or highways to serve the subdivision.
 - <u>Staff Comment</u>: The proposed application will only create 3 parcels. This is not sufficient to require new streets or highways.
- h) Physical characteristics of the land such as floodplain, slope and soil.
 - <u>Staff Comment</u>: The parcels are located within a 1% FEMA Flood Hazard. The parcels are also located on flat area and are suitable for development.
- i) The recommendations and comments of those entities reviewing the tentative parcel map pursuant to NRS 278.330 and 278.348, inclusive.
 - <u>Staff Comment</u>: These provisions of statue refer to the preparation of tentative maps. All recommend conditions of approval from the reviewing agencies have been included with the staff report.
- j) The availability and accessibility of fire protection including, but not limited to, the availability and accessibility of water and services for the prevention and containment of fires including fires in wild lands.
 - <u>Staff Comment</u>: The application includes public access sufficient for TMFPD to provide fire access. All additional fire access and fire regulation will be addressed at the building permit stage.
- k) Community antenna television (CATV) conduit and pull wire.
 - Staff Comment: There is access to CATV conduit and pull wire.
- I) Recreation and trail easements.
 - <u>Staff Comment</u>: The application was forwarded to Washoe County Parks Program; no conditions were received.
- Subdivision improvement considerations for second or subsequent parcel maps pursuant to Washoe County Code, Section 110.606.30(d) and which are in addition to the criteria listed above.

Recommendation

After a thorough analysis and review, Parcel Map Case Number WTPM20-0016 is being recommended for approval with conditions. Staff offers the following motion for the Parcel Map Review Committee's consideration.

Motion

I move that, after giving reasoned consideration to the information contained within the staff report and the information received during the public meeting, that the Washoe County Parcel Map Review Committee approve Parcel Map Case Number WTPM20-0016 for Silverado Eagle Canyon, LLC subject to the conditions of approval included as Exhibit A with the staff report, and make the determination that the following criteria is or will be adequately provided for pursuant to Washoe County Code, Section 110.606.30

- 1) General improvement considerations for all parcel maps including, but not limited to:
 - a) Environmental and health laws and regulations concerning water and air pollution, the disposal of solid waste, facilities to supply water, community or public sewage disposal and, where applicable, individual systems for sewage disposal;
 - b) The availability of water which meets applicable health standards and is sufficient for the reasonably foreseeable needs of the subdivision;
 - c) The availability and accessibility of utilities;
 - d) The availability and accessibility of public services such as schools, police and fire protection, transportation, recreation and parks;
 - e) Conformity with the zoning ordinances and master plan;
 - f) General conformity with the governing body's master plan of streets and highways;
 - g) The effect of the proposed subdivision on existing public streets and the need for new streets or highways to serve the subdivision;
 - h) Physical characteristics of the land such as floodplain, slope and soil;
 - i) The recommendations and comments of those entities reviewing the tentative parcel map pursuant to NRS 278.330 and 278.348, inclusive;
 - j) The availability and accessibility of fire protection including, but not limited to, the availability and accessibility of water and services for the prevention and containment of fires including fires in wild lands;
 - k) Community antenna television (CATV) conduit and pull wire; and
 - I) Recreation and trail easements.
- 2) Subdivision improvement considerations for second or subsequent parcel maps pursuant to Washoe County Code, Section 110.606.30(d) and which are in addition to the criteria listed above.

Appeal Process

Parcel Map Review Committee action will be effective 10 calendar days after the written decision is filed with the Secretary to the Parcel Map Review Committee, unless the action is appealed to the Washoe County Board of County Commissioners, in which case the outcome of the appeal shall be determined by the Board of County Commissioners. Any appeal must be filed in writing within 10 calendar days from the date the written decision is filed with and signed by the Secretary of the Parcel Map Review Committee and mailed to the applicant.

Applicant/Owner: Silverado Eagle Canyon, LLC

5525 Kietzke Lane, Suite 102

Reno, NV 89511

Representative: Kevin Almeter

1361 Corporate Blvd. Reno, NV 89502



Conditions of Approval

Tentative Parcel Map Case Number WTPM20-0016

The tentative parcel map approved under Parcel Map Case Number WTPM20-0016 shall be carried out in accordance with the conditions of approval granted by the Washoe County Parcel Map Review Committee on January 14, 2021. Conditions of approval are requirements placed on a permit or development by each reviewing agency. These conditions of approval may require submittal of documents, applications, fees, inspections, amendments to plans, and more. These conditions do not relieve the applicant of the obligation to obtain any other approvals and licenses from relevant authorities required under any other act or to abide by all other generally applicable codes, and neither these conditions nor the approval by the County of this project/use override or negate any other applicable restrictions on uses or development on the property.

<u>Unless otherwise specified</u>, all conditions related to the approval of this tentative parcel map shall be met or financial assurance must be provided to satisfy the conditions of approval prior to the recordation of a final parcel map. The agency responsible for determining compliance with a specific condition shall determine whether the condition must be fully completed or whether the applicant shall be offered the option of providing financial assurance. All agreements, easements, or other documentation required by these conditions shall have a copy filed with the County Engineer and the Planning and Building Division.

Compliance with the conditions of approval related to this tentative parcel map is the responsibility of the applicant, his/her successor in interest, and all owners, assignees, and occupants of the property and their successors in interest. Failure to comply with any of the conditions imposed in the approval of the tentative parcel map may result in the institution of revocation procedures.

Washoe County reserves the right to review and revise the conditions of approval related to this tentative parcel map should it be determined that a subsequent license or permit issued by Washoe County violates the intent of this approval.

For the purpose of conditions imposed by Washoe County, "may" is permissive and "shall" or "must" is mandatory.

Conditions of approval are usually complied with at different stages of the proposed project. Those stages are typically:

- Prior to recordation of a final map.
- Prior to obtaining a final inspection and/or a certificate of occupancy.
- Prior to the issuance of a business license or other permits/licenses.
- Some "conditions of approval" are referred to as "operational conditions." These conditions must be continually complied with for the life of the project.

FOLLOWING ARE CONDITIONS OF APPROVAL REQUIRED BY THE REVIEWING AGENCIES. EACH CONDITION MUST BE MET TO THE SATISFACTION OF THE ISSUING AGENCY.

Washoe County Planning and Building Division

1. The following conditions are requirements of the Planning and Building Division, which shall be responsible for determining compliance with these conditions.

Contact: Chris Bronczyk; 775.328.3612; cbronczyk@washoecounty.us

- a. The applicant shall attach a copy of the action order approving this project to all permits and applications (including building permits) applied for as part of this tentative parcel map.
- b. The final map shall be in substantial compliance with all plans and documents submitted as part of this tentative parcel map application, and with any amendments imposed by the Parcel Map Review Committee. All documentation necessary to satisfy the conditions noted below shall accompany the final map when submitted to the County Engineer and the Planning and Building Division.
- c. The applicant shall comply with all the conditions of approval and shall submit a final map for signature by the Director of the Planning and Building Division within 22 months from the date of approval by the Parcel Map Review Committee. Each agency responsible for imposing conditions may determine whether its conditions must be fully completed or whether the applicant shall be offered the option of providing financial assurances as a means of assuring compliance.
- d. The final map shall contain the following jurat:

DIRECTOR OF PLANNING AND BUILDING CERTIFICATE

THE FINAL PARCEL MAP CASE NO. WTPM20-0016 MEETS ALL APPLICABLE STATUTES, ORDINANCES AND CODE PROVISIONS; IS IN SUBSTANTIAL CONFORMANCE WITH THE TENTATIVE MAP AND ITS CONDITIONS, WHICH ARE INCORPORATED HEREIN BY THIS REFERENCE, AND THOSE CONDITIONS HAVE BEEN SATISFIED FOR RECORDATION OF THIS MAP. THE OFFER(S) OF DEDICATION IS (ARE) REJECTED AT THIS TIME, BUT WILL REMAIN OPEN IN ACCORDANCE WITH NEVADA REVISED STATUTES CHAPTER 278.

THIS FINAL MAP IS APPI	ROVED AND ACCEPT	${\sf \GammaED}$ ${\sf THIS}$ $__$	DAY OF
	, BY THE DIREC	CTOR OF PLA	NNING AND
BUILDINIG OF WASHOE	COUNTY, NEVADA,	IN ACCORD	ANCE WITH
NEVADA REVISED STATU	TES 278.471 THROUG	SH 278.4725.	

MOJRA HAUENSTEIN, DIRECTOR, PLANNING AND BUILDING DIVISION

- e. The applicant shall provide verification to the Planning and Building Division that all conditions from the Truckee Meadows Fire Protection District have been satisfied.
- f. The applicant has indicated that the proposed improvements will not exceed the major grading thresholds that require a special use permit. If the final construction drawings for the map include grading that exceeds the Major Grading Permit Thresholds listed in Article 438 Grading Standards, the applicant shall apply for a special use permit for grading; this approval may take up to three months to process. In addition, all related standards within the Washoe County Development Code shall be met on the construction drawings.

g. The approval for this tentative parcel map does not include improvements for driveways to building pads. Grading for access to building pads, if they exceed the criteria stated in the previous condition, shall require a special use permit.

Washoe County Engineering and Capital Projects

2. The following conditions are requirements of the Engineering and Capital Projects, which shall be responsible for determining compliance with these conditions.

Contact: Wayne Handrock; 775.328.2318; whandrock@washoecounty.us

- a. Comply with the conditions of the Washoe County technical check for this map.
- b. Complete the Surveyor's Certificate.
- c. All boundary corners must be set.
- d. Add a Security Interest Holder's Certificate to the map if applicable.
- e. Add the following note to the map; "All properties, regardless if they are located within or outside of a FEMA designated flood zone, may be subject to flooding. The property owner is required to maintain all drainage easements and natural drainages and not perform or allow unpermitted and unapproved modifications to the property that may have detrimental impacts to surrounding properties."

Washoe County Health District

3. The following conditions are requirements of Environment Health Services, which shall be responsible for determining compliance with these conditions.

Contact: James English, 775.328.2610, jenglish@washoecounty.us

- a. The WCHD has no comments or objections to this application as submitted as the proposed parcels will be served by community water and sewer service.
- b. Future development of the parcels will be reviewed as applicable by the WCHD

*** End of Conditions ***



WASHOE COUNTY

COMMUNITY SERVICES DEPARTMENT Engineering and Capital Projects

1001 EAST 9TH STREET RENO, NEVADA 89512 PHONE (775) 328-3600 FAX (775) 328.3699

INTEROFFICE MEMORANDUM

PARCEL MAP REVIEW

DATE: December 10, 2020

TO: Chris Bronczyk, Planner - Department of Community Services

FROM: Wayne Handrock, PLS, Engineering and Capital Projects Division

SUBJECT: Parcel Map for: Silverado Eagle Canyon

Parcel Map Case No.: WTPM20-0016

APN: 532-324-05 & 09

Review Date: December 10, 2020

The Engineering and Capital Projects Division has reviewed the subject parcel map and the following conditions must be successfully completed prior to final approval of this application by the Division.

- 1. Comply with the conditions of the Washoe County technical check for this map.
- 2. Complete the Surveyor's Certificate.
- 3. All boundary corners must be set.
- 4. Add a Security Interest Holder's Certificate to the map if applicable.
- 5. Add the following note to the map; "All properties, regardless if they are located within or outside of a FEMA designated flood zone, may be subject to flooding. The property owner is required to maintain all drainage easements and natural drainages and not perform or allow unpermitted and unapproved modifications to the property that may have detrimental impacts to surrounding properties."









December 5, 2020

Washoe County Community Services Planning and Development Division PO Box 11130 Reno, NV 89520-0027

RE: Silverado Eagle Canyon LLC; 532-324-05 & 06

Tentative Parcel Map; WTPM20-0016

Dear Washoe County Staff:

The following conditions are requirements of the Washoe County Health District, Environmental Health Services Division, (WCHD) which shall be responsible for determining compliance with these conditions.

Contact Name - James English - jenglish@washoecounty.us

- a) Condition #1: The WCHD has no comments or objections to this application as submitted as the proposed parcels will be served by community water and sewer service.
- b) Condition #2: Future development of the parcels will be reviewed as applicable by the WCHD.

If you have any questions or would like clarification regarding the foregoing, please contact James English, EHS Supervisor at jenglish@washoecounty.us regarding all Health District comments.

Sincerely,

James English, REF ENS Supervisor

Environmental Health Services Washoe County Health District



7

OFFICIAL PLAT OF

700

OF

SHEET

UGHFARES UGHFARES OWS WATER ED SNOW OL SIGNAGE, ; AND THIS PLAT

LIABILLY COMPANT, IS THE OWNER OF THE TRACT OF LIABILLY COMPANT, IS THE OWNER OF THE TRACT OF LIABILLY CONSENTED TO THE PREPARATION AND RECORDATION CIN COMPLIANCE WITH AND SUBJECT TO THE PROVISIONS THE STREETS, AVENUES, DRIVES, COURTS AND HIGHWAY SHOWN ARE HEREBY GRANTED, DEDICATED AND SET APPORTEY AND WASHOE COUNTY PERMANENT EASEMEN STORAGE, SIGHT DISTANCE, AND THE CONSTRUCTION AND DRAINAGE AND UTILITY SYSTEMS, TOGETHER WITH THE LAREBY GRANTS TO THE TRUCKEE MEADOWS WATER ALL FOR WATER FACILITIES WITH THE RIGHT OF ACCESS THE ASSOCIATED APPURTENANCES ARE HEREBY DEDICATED ASSOCIATED APPURTENANCES ARE HEREBY DEDICATED OWNER AND ITS ASSIGNS AGREE TO THE USE OF RESID

CERTIFICATE

owner

THIS IS TO CERTIFY LIABILITY COMPANY,

PLAT
S AND
FACILITIES A'
AUTHORITY

MOONBEAM YAW GIMARYA SPARKS EGYPTIAN DR. PALM DESERT DR. MERCEDES DRIVE TEVE TO

12020

Manager

President

NAME DITTE (PRINT)

CANYON, LLC LIABILITY COMPANY

SILVERADO A NEVADA

ACKNOWLEDGMENT:

STATE OF Notacla COUNTY OF WASTAGE

ON THIS DUE DAY OF TEDVUALLY OF SILVERADO E PERSONALLY KNOWN TO ME OR PROVED TO ME ON WHO EXECUTED THE ABOVE INSTRUMENT FOR THE PL ~~

NOTARY PUBLIC

CERTIFICATE RS SEČURITY INTEREST HOLDE

THIS IS TO CERTIFY THAT THE SECURITY INTEREST HOLDERS HAVE CONSENTED TO THE PREPARATION AND RECORDATION OF ALL UTILITY EASEMENTS SHOWN HEREON, AND HEREON, AND HEREON, AND HEREON, AND HEREBY SUBORDINATES ANY LIENS HELD BY THE UNDERSIGNED TO THE UTILITY EASEMENTS CREATED BY THIS MAP, AND THAT IN THE EVENT OF ANY ENFORCEMENT OF THE UNDERSIGNED'S LIEN, THE UTILITY EASEMENTS WOULD REMAIN AN EASEMENT AND ENCUMBRANCE ON THE PROPERTY.

WESTERN ALLIANCE BANK, AN ARIZONA CORPORATION, FOR THE CONSTRUCTION DEED OF TRUST RECORDED DECEMBER 11, 2019 AS DOCUMENT NO. 4981445. BY DOCUMENT NO. 5000 GO ONLY NEVADA
OF WASHOE COUNTY, NEVADA

LIABILITY COMPANY, FOR THE DEED OF TRUST RECORDED BY DOCUMENT NO 5002.095 OFFICIAL EAGLE CANYON INVESTORS, LLC A NEVADA LIMITED DECEMBER 11, 2018 AS DOCUMENT NO. 4872392. RECORDS OF WASHOE COUNTY, NEVADA

ROBERT M. SADER AND CANDICE K. SADER, CO—TRUSTEES OF THE SADER NEVADA TRUST DATED DECEMBER 12, 1995 AND JESSE HAW AND AMBER HAW, CO—TRUSTEES OF THE JESSE AND AMBER HAW FAMILY TRUST DATED NOVEMBER 13, 2000, FOR THE DEED OF TRUST RECORDED NOVEMBER 13, 2019 AS DOCUMENT NO. 4972441, MODIFIED UNDER DOCUMENT NO. 4981446 RECORDED DECEMBER 11, 2019. BY DOCUMENT NO SOCIET OF THE OFFICIAL RECORDS OF WASHOE COUNTY, NEVADA

COMPANY CERTIFICATE TITLE

THE UNDERSIGNED HEREBY CERTIFIES THAT THIS PLAT HAS BEEN EXAMI EAGLE CANYON, LLC, A NEVADA LIMITED LIABILITY COMPANY OWN OF RI LANDS DELINEATED HEREON AND THAT THEY ARE THE ONLY OWNERS O NO ONE HOLDS OF RECORD A SECURITY INTEREST IN THE LANDS, THAT RECORD AGAINST THE OWNERS FOR DELINQUENT STATE, COUNTY, MUNIC COLLECTED AS TAXES OR SPECIAL ASSESSMENTS. WESTERN TITE COMPANY
BY:

imjetti, AVP I JEBBIE H.

CERTIFICATE: HEALTHOFBOARD DISTRICT

THIS FINAL MAP IS APPROVED BY THE WASHOE COUNTY DISTRICT BOARD OF HEALTH. THIS APPROVAL CONCERNS SEWAGE DISPOSAL, WATER POLLUTION, WATER QUALITY AND WATER SUPPLY FACILITIES AND IS PREDICATED UPON PLANS FOR A PUBLIC WATER SUPPLY AND A COMMUNITY SYSTEM FOR DISPOSAL OF SEWAGE.

06/09/2020 DATE REQUIREMENTS **PROVISIONS** S IN CONFORMANCE EVELOPMENT CODE) RESOURCE THE PROJECT/DEVELOPMENT DEPICTED ON THIS MAF & SEWER OF HEALTH FORD THE DISTRICT BOARD WATER

3/6/2020 DATE CERTIFICATE WASHOE COUNTY COMMUNITY SERVICES DEPARTMEN COMPANIES UTILITY

SHOWN ON THIS PLAT HAVE BEEN CHECKED, ACCEPTED AND APPROVED BY THE AND PUBLIC UTILITY COMPANIES, WASHOE COUNTY COMMUNITY SERVICES TRUCKEE MEADOWS WATER AUTHORITY.	2//3/2020	COMPANY D/B/A NV ENERGY AGBINT DATE DATE	2-13-2020	NEVADK (BELL D/B/A AT&T NEVADACLIFF COOPSE MELOSP PLANNING DATE	Construction Manager 3-14-30		my 3/6/3020	NUNITY SERVICES DEPARTMENT
THE UTILITY EASEMENTS SHOWN ONDERSIGNED CABLE TV AND PUREPARTMENT AND AND TRUCKEE	L'ALAM!	SIERRA PACIFIC POWER COMPANY		NEVADK (BELL D/B/A AT&T NEVA	Dove (D) Construction	CHARTER COMMUNICATIONS	I would find	COM

P.2in

TRUCKEE MEADOWS MATER AUTHORITY, John WATER RESOURCES Manager

CLIMULATIVE INDEXES SHOULD BE EXAMINED FOR ANY SUBSEQUENT CHANGES TO THIS MAP

NOTES.

PUBLIC UTILITY AND CABLE TV EASEMENTS ARE HEREBY GRANTED, 10' IN WIDTH COINCIDENT WITH ALL STREET RIGHTS-OF-WAY, 5' IN WIDTH COINCIDENT WITH ALL OTHER EXTERIOR BOUNDARIES, AND 10' IN WIDTH CENTERED ON ALL INTERIOR PROPERTY LINES.

MAP

VICINITY

TO SCALE

A PUBLIC UTILITY AND CABLE TV EASEMENT IS HEREBY GRANTED WITHIN EACH LOT FOR THE EXCLUSIVE PURPOSE OF INSTALLING AND MAINTAINING UTILITY SERVICE FACILITIES TO THAT LOT AND THE RIGHT TO EXIT THAT LOT WITH SAID UTILITY SERVICE FACILITIES FOR THE PURPOSE OF SERVING OTHER LOTS AT LOCATIONS MUTUALLY AGREED UPON BY THE OWNER OF RECORD, AT THAT TIME, AND THE UTILITY AND CABLE TV COMPANIES. N

DRAINAGE FACILITES LOCATED WITHIN A "PRIVATE DRAINAGE EASEMENT" WITHIN COMMON AREA PARCELS ARE PRIVATELY OWNED AND SHALL BE PERPETUALLY FUNDED AND MAINTAINED BY THE HOMEOWNERS ASSOCIATION. ALL PUBLIC UTILITY EASEMENTS SHALL INCLUDE CABLE TELEVISION AND TRUCKEE MEADOWS WATER Ŋ

DRAINAGE FACILITIES LOCATED WITHIN A "COUNTY MAINTAINED DRAINAGE EASEMENT" ON PRIVATE PROPERTY OR COMMON AREA PARCELS ARE PUBLIC FACILITIES AND SHALL BE MAINTAINED BY WASHOE COUNTY.

A PERMANENT BLANKET PRIVATE STORM DRAIN AND PRIVATE DRAINAGE EASEMENT IS HEREBY GRANTED OVER ALL COMMON AREAS. ALL PRIVATELY OWNED DRAINAGE FACILITIES WITHIN ALL COMMON AREAS SHALL BE MAINTAINED BY THE HOMEOWNER'S ASSOCIATION.

A BLANKET SANITARY SEWER EASEMENT AND PUBLIC UTILITY EASEMENT IS HEREBY GRANTED OVER COMMON AREAS AS SHOWN HEREON. SAID EASEMENT INCLUDES THE INSTALLATION, ACCESS AND MAINTENANCE OF SAID UTILITIES.

A 10 FOOT PUBLIC UTILITY, TRAFFIC CONTROL SIGNAGE, SIDEWALK, PLOWED SNOW STORAGE AND USPS MAIL DELIVERY FACILITY EASEMENT IS HEREBY GRANTED ALONG ALL STREET RIGHTS-OF-WAY AND THE 10' PLOWED SNOW STORAGE EASEMENT IS FOR PLOWED SNOW FROM STREET RIGHT-OF-WAY ONLY. NO OWNER OR TENANT SHALL OBSTRUCT A DRAINAGE EASEMENT OR CHANNEL WITHIN THE TRACT.

NO CERTIFICATE OF OCCUPANCY SHALL BE ISSUED UNTIL SEWER FACILITIES HAVE BEEN COMPLETED AND ACCEPTED BY THE WASHOE COUNTY COMMUNITY SERVICES DEPARTMENT AND WATER FACILITIES HAVE BEEN COMPLETED AND ACCEPTED BY TRUCKEE MEADOWS WATER AUTHORITY.

NO HABITABLE STRUCTURES SHALL BE LOCATED ON A FAULT THAT HAS BEEN ACTIVE DURING THE HOLOCENE EPOCH OF GEOLOGICAL TIME. 72

COMMON AREAS SHOWN HEREON SHALL BE PRIVATELY MAINTAINED AND PERPETUALLY FUNDED BY THE HOME OWNER'S ASSOCIATION.

8-6-7020 DATE

THE SUBJECT PROPERTY IS SUBJECT TO AVIGATION EASEMENTS PER DOCUMENT NO.S 2564445, 2641850, & 4475933 4. 13.

EACH PARCEL CREATED BY THIS MAP IS REQUIRED TO HAVE A SEPARATE WATER METER AND WATER SERVICE LINE THE WATER PURVEYOR SHALL HAVE THE RIGHT TO INSTALL A WATER METER IN THE 10' PUBLIC UTILITY EASEMENT ADJACENT TO THE STREET TO SERVE EACH PARCEL RESPECTIVELY. TRUCKEE MEADOWS WATER AUTHORITY IS HEREBY GRANTED A BLANKET WATER FACILITY EASEMENT WITHIN ALL STREETS OFFERED FOR DEDICATION AND WILL REMAIN UNTIL SUCH TIME AS THE STREETS ARE ACCEPTED FOR DEDICATION.

15.

THOSE PORTIONS OF THE SANITARY SEWER EASEMENT, WITHIN THE RIGHT—OF—WAY GRANTED HEREON, PER DOCUMENT NO. 3386310 ARE HEREBY RELINQUISHED UPON THE COUNTY'S ACCEPTANCE OF SAID RIGHTS—OF—WAY.

THE TEMPORARY TMWA WATER LINE EASEMENTS AND TEMPORARY ACCESS EASEMENT GRANTED HEREON SHALL TERMINATE UPON WASHOE COUNTY'S ACCEPTANCE OF FUTURE STREET DEDICATIONS OVER SAID EASEMENTS.

17.

WASHOE COUNTY WILL PRE—ASSIGN ADDRESSES TO BE RELEASED ONCE AN ASSESSOR'S NUMBER HAS BEEN ESTABLISHED. IF STRUCTURE PLACEMENT DOES NOT REFLECT THE STREET ON WHICH THE PRE—ASSIGNED ADDRESS IS ISSUED, THE DEVELOPER WILL REQUEST A NEW ADDRESS PRIOR TO ISSUANCE OF A BUILDING PERMIT. 6 18.

COMMON AREAS. 13 LOTS EAGLE CANYON RANCH. THE AREAS TO DATE: ALL PROPERTIES, REGARDLESS IF THEY ARE LOCATED WITHIN OR OUTSIDE OF A FEMA DESIGNATED FLOOD ZONE, MAY BE SUBJECT TO FLOODING. THE PROPERTY OWNER IS REQUIRED TO MAINTAIN ALL DRAINAGE EASEMENTS AND NATURAL DRAINAGES AND NOT PERFORM OR ALLOW UNPERMITTED AND UNAPPROVED MODIFICATIONS TO THE PROPERTY THAT MAY HAVE DETRIMENTAL IMPACTS TO SURROUNDING PROPERTIES. THE TENTATIVE MAP FOR EAGLE CANYON RANCH WAS APPROVED FOR 465 LOTS AND ASSOCIATED C WERE TRANSFERRED TO PYRAMID RANCH ANNEX (TM16-008), LEAVING A TOTAL OF 452 LOTS FOR I FOLLOWING TABLE IS ZONING/DENSITY/COMMON AREA BREAKDOWN OF SUBDIVIDED AND PARCELED A (MDS = MEDIUM DENSITY SUBURBAN • 3 LOTS PER ACRE, ECR = EAGLE CANYON RANCH) 20.

NO DIRECT ACCESS FROM LOTS 168 THROUGH 183, INCLUSIVE SHALL BE ALLOWED ONTO WASHOE COUNTY PARCEL PARCEL MAP NO. 4491. COMMON AREAS A AND B SHOWN HEREON ARE OPEN SPACE AND WILL BE PRESERVED IN PERPETUITY. 22.

MAP LOTS REMAINING	436	377	319	271	227	181	133		
(ACRES)	0	1.69	0.07	0.75	2.60	1.40	0.40	6.91	
(LOTS/ACRES)								3.12	
MAP NO.	5124	5186	5209	5284	5312	5348			
PLATTED	16	59	58	48	44	46	48	319	
(ACRES)	4.47	21.03	18.32	16.19	14.41	13.94	13.87	102.23	
(ACRES)	4.47	21.03	18.32	16.19	14.41	13.94	13.87	102.23	
DESIGNATION	ECR UNIT 1	ECR UNIT 2	ECR UNIT 3	ECR UNIT 4	ECR UNIT 5	ECR UNIT 6	ECR UNIT 7	TOTAL	

CERTIFICATETAX

TAXES ON THE LAND FOR THE EFERRED PROPERTY TAXES FOR HAS BEEN PAID PURSUANT TO 2019 THE UNDERSIGNED HEREBY CERTIFIES THAT ALL PROPERTY I HAVE BEEN PAID AND THAT THE FULL AMOUNT OF ANY DEF CONVERSION TO THE PROPERTY FROM AGRICULTURAL USE HN.R.S. 3614.265. -020-285

2 14 2020 DATE APN: 532-020-28 (5:1/1ed as WASHOE COUNTY TREASURER Dearty Tocosurer Jes M

THIS PLAT IS APPROVED BY THE STATE OF NEVADA DIVISION OF WATER RESOURCES OF THE DEPARTMENT OF CONSERVATION AND NATURAL RESOURCES CONCERNING WATER QUANTITY SUBJECT TO THE REVIEW OF APPROVAL ON FILE IN THIS OFFICE. RESOURCES **NOISINIO**

OF WATER

NAME

CERTIFICATE

Malcolm / Wilbory, P.F., Water Rights Soction Childs DINSION OF WATER RESOURCES

CERTIFICATE SERVICES COMMUNITY THE TENTATIVE MAP FOR EAGLE CANYON RANCH, TM13—002, WAS APPROVED BY THE WASHOE COUNTY PLANNING COMMISSION ON THE 6TH DAY OF AUGUST, 2013. THE FIRST FINAL MAP FOR THIS TENTATIVE MAP WAS APPROVED AND ACCEPTED FOR RECORDATION JUNE 29, 2015. THE MOST RECENTLY RECORDED FINAL MAP, EAGLE CANYON RANCH — UNIT 6, FOR THIS TENTATIVE MAP WAS APPROVED AND ACCEPTED FOR RECORDATION ON OCTOBER 30, 2019.

THE NEXT FINAL MAP FOR TM13-002 MUST BE APPROVED AND ACCEPTED FOR RECORDATION BY THE PLANNING AND BUILDING DIRECTOR ON OR BEFORE THE EXPIRATION DATE, THE 29 DAY OF JUNE 100 DATE, THE 29 DAY OF THE TENTATIVE MAP MUST BE APPROVED BY THE WASHOE COUNTY PLANNING COMMISSION ON OR BEFORE SAID DATE. THIS FINAL MAP, EAGLE CANYON RANCH — UNIT 7, MEETS ALL APPLICABLE STATUTES, ORDINANCES AND CODE PROVISIONS; IS IN SUBSTANTIAL CONFORMANCE WITH THE TENTATIVE MAP; AND ALL CONDITIONS HAVE BEEN MET FOR THE PURPOSES OF RECORDATION.

THIS FINAL MAP IS APPROVED AND ACCEPTED FOR RECORDATION THIS AS DAY OF JUNE, 202D BY THE WASHOE COUNTY PLANNING AND BUILDING DIRECTOR. THE OFFER OF DEDICATION FOR STREETS, DRIVES, COURTS AND SEWERS IS REJECTED AT THIS TIME, BUT WILL REMAIN OPEN IN ACCORDANCE WITH NRS CHAPTER 278.


3

6-25-DATE MOJRA HAUENSTEIN PLANNING AND BUILDING DIRECTOR I HEREBY CERTIFY THAT I HAVE EXAMINED THIS PLAT CONSISTING OF 2 SHEETS, AND THAT I AM SATISFIED SAID PLAT IS TECHNICALLY CORRECT AND THAT AN ADEQUATE PERFORMANCE GUARANTEE HAS BEEN FILED GUARANTEEING THE MONUMENTS AS SHOWN HEREON WILL BE SET BY 3-13-21

CERTIFICATE:

SURVEYOR'S

COUNTY



CERTIFICATE: SURVEYOR'S I, DANIEL A. BIGRIGG, A PROFESSIONAL LAND SURVEYOR LICENSED IN THE STATE OF NEVADA, CERTIFY THAT:

THIS PLAT REPRESENTS THE RESULTS OF A SURVEY CONDUCTED UNDER MY DIRECT SUPERVISION AT THE INSTANCE OF SILVERADO EAGLE CANYON, LLC, A NEVADA LIMITED LIABILITY COMPANY.

THE LANDS SURVEYED LIE WITHIN PORTIONS OF THE NORTHWEST 1/4 OF SECTION 26 AND THE NORTHEAST 1/4 OF SECTION 27 TOWNSHIP 21 NORTH, RANGE 20 EAST, M.D.M., WASHOE COUNTY, NEVADA, AND THE SURVEY WAS COMPLETED ON FONCOUNTY,

THIS PLAT COMPLIES WITH THE APPLICABLE STATE STATUTES AND ANY LOCAL ORDINANCES IN EFFECT ON THE DATE THAT THE GOVERNING BODY GAVE ITS FINAL APPROVAL. m

THE MONUMENTS DEPICTED ON THE PLAT WILL BE OF THE CHARACTER SHOWN AND OCCUPY THE POSITIONS INDICATED BY MONOW BOOK AND AN APPROPRIATE FINANCIAL GUARANTEE WILL BE POSTED WITH THE GOVERNING BODY BEFORE RECORDATION TO ENSURE THE INSTALLATION OF THE MONUMENTS.



DANIEL A. BIGRIGG, P.L.S. NEVADA CERTIFICATE NO. 19716

EAGLE FILED FOR RECORD AT THE REQUEST OF SILVECADO ÉAQUE (ADUPA 1 ON THIS 30th DAY OF TILLDE 2020, AT 50 MINUTES PAST 10 O'CLOCK. A.M., OFFICIAL RECORDS OF WASHOE COUNTY NEVADA. CORDEN Jeallee 5046083 BY: CT. FILE NO.

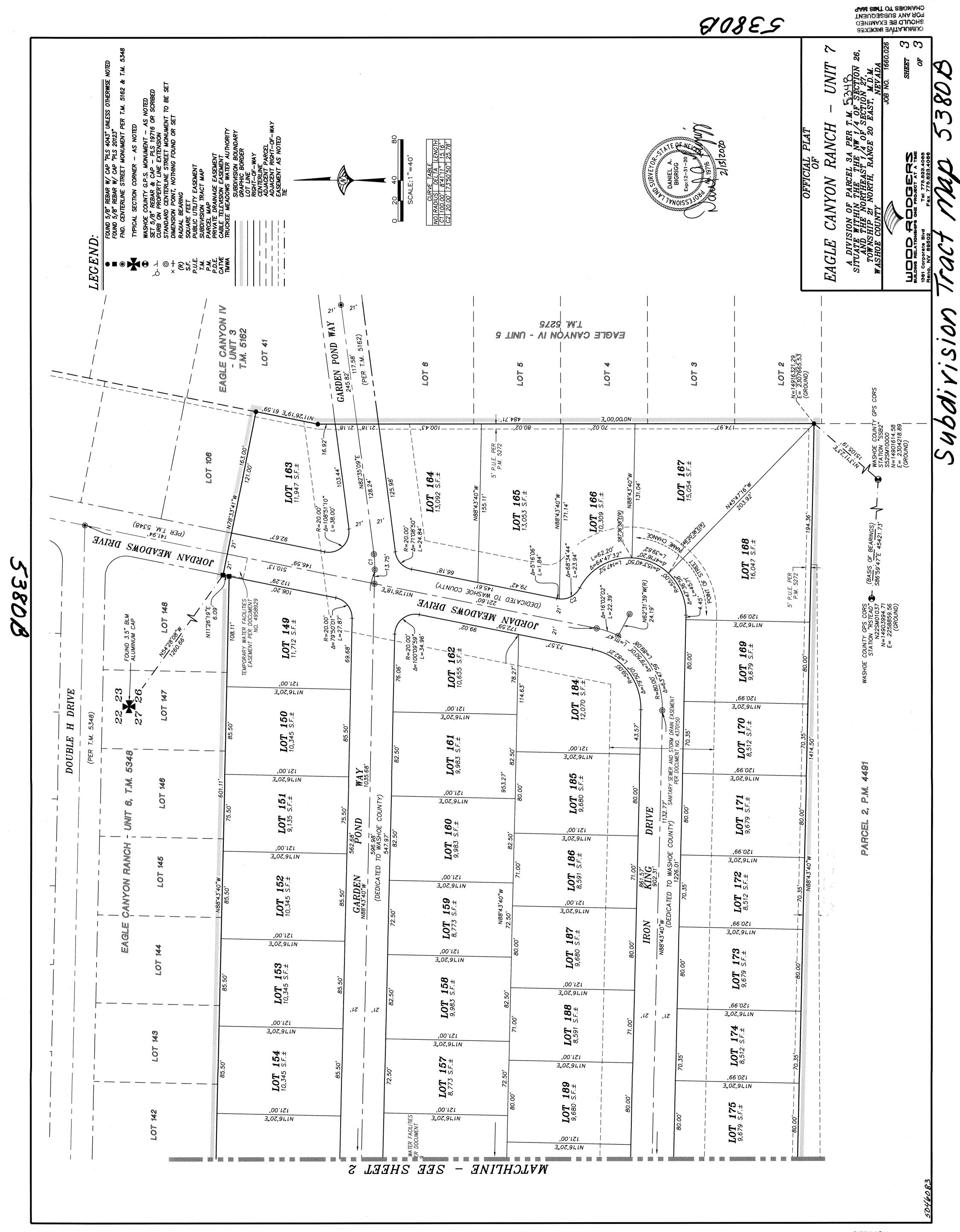
A DIVISION OF PARCEL 3A PER T.M. 5348
SITUATE WITHIN THE THE NW 1/4 OF SECTION 26,
AND THE NORTHEAST 1/4 OF SECTION 27,
TOWNSHIP 21 NORTH, RANGE 20 EAST, M.D.M.
WASHOE COUNTY
JOB NO. 1660.026 UNIT CANYON RANCH

EUILDING RELATIONSHIPS ONE PROJECT AT A TIME 1361 Corporate Bivd Tel 775.823.4068 Reno, NV 89502 Fax 775.823.4069

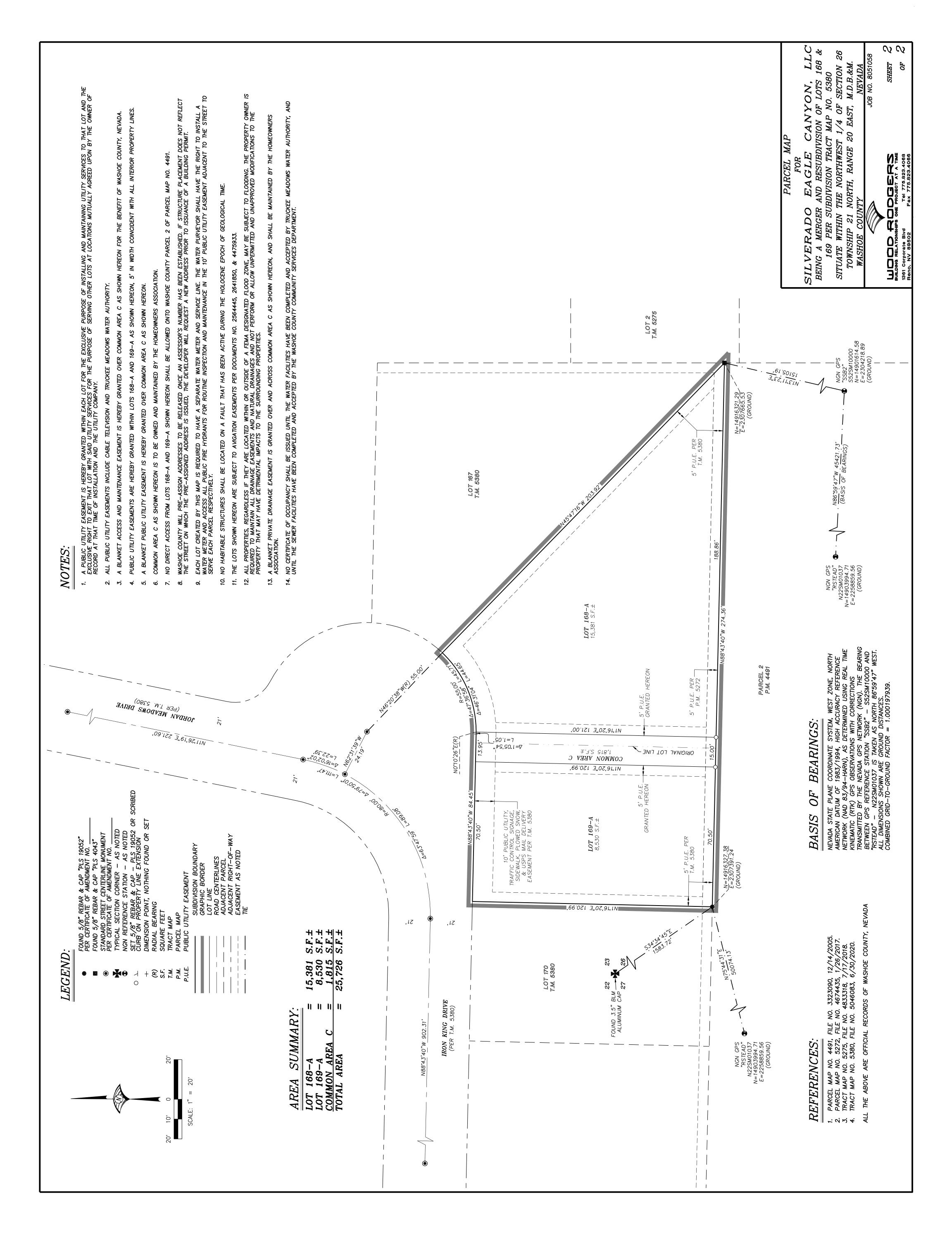
Ma Tract Sion Subdi

88.00

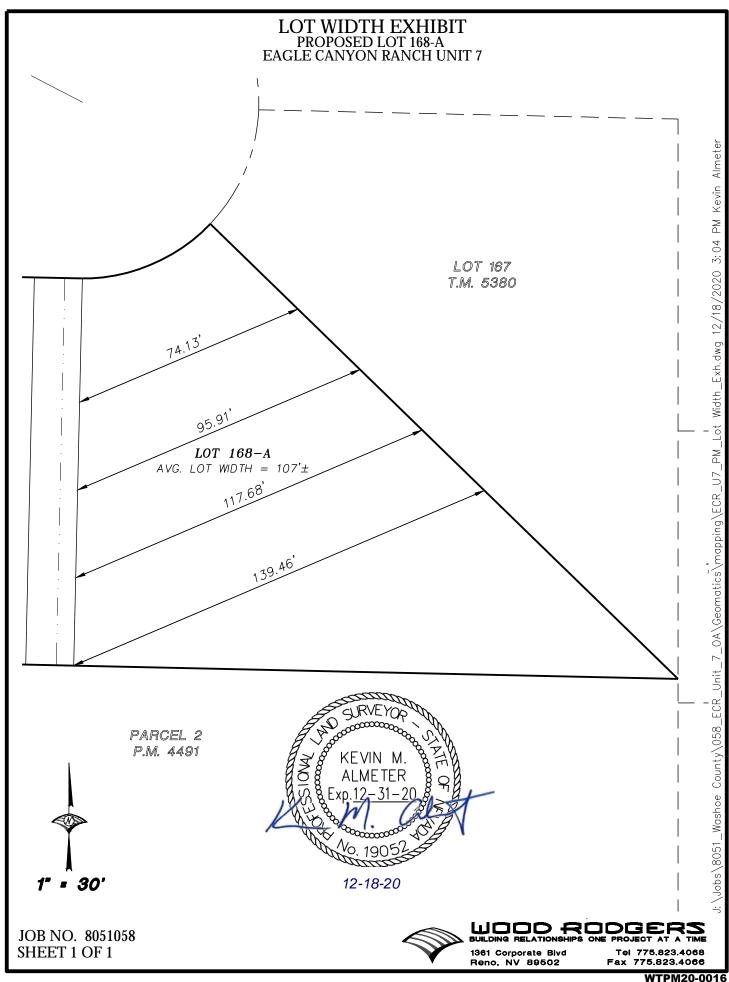
OLIMAATIVE INDEXES SHOULD BE EXAMINED FOR ANY SUBSEQUENT CHANGES TO THIS MAP

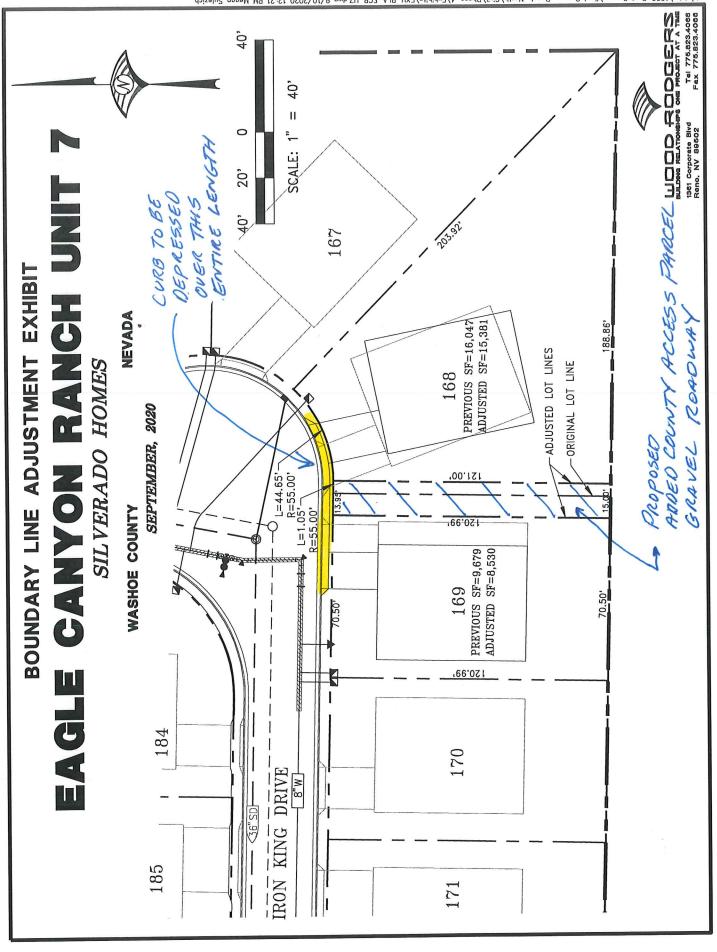


CLIMULATIVE INDEXES SHOULD BE EXAMINED FOR ANY SUBSEQUENT CHANGES TO THIS MAP



1:\Jobs\8051_Washoe County\058_ECR_Unit_7_0A\Geomatics\mapping\ECR_U\7_PM.dwg 11\6\2020 11:12 AM Paul Roulias





Community Services Department Planning and Building

TENTATIVE PARCEL MAP

(see page 6)

PARCEL MAP WAIVER

(see page 11)

APPLICATION



Community Services Department Planning and Building 1001 E. Ninth St., Bldg. A Reno, NV 89512-2845

Telephone: 775.328.6100

Tentative Parcel Map

Washoe County Code (WCC) Chapter 110, Article 606, Tentative Parcel Map, prescribes the requirements for and waiver of, parcel maps. A parcel map shall be required for all subdivisions, merger, and re-subdivision of existing lots, and common-interest communities consisting of four (4) or fewer units. The Parcel Map Review Committee shall approve, conditionally approve, or deny the tentative parcel map within sixty (60) days of the date that the application is determined to be complete. See WCC 110.606, for further information.

Development Application Submittal Requirements

This sheet must accompany the original application and be signed by the Professional Land Surveyor.

- Fees: See Master Fee Schedule. Bring payment with your application to Community Services
 Department (CSD). Make check payable to Washoe County. There may also be a fee due to the
 Engineering Department for Technical Plan Check.
- 2. **Development Application:** A completed Washoe County Development Application form.
- 3. **Owner Affidavit:** The Owner Affidavit must be signed and notarized by all owners of the property subject to the application request.
- 4. **Proof of Property Tax Payment:** The applicant must provide a written statement from the Washoe County Treasurer's Office indicating all property taxes for the current quarter of the fiscal year on the land have been paid.
- 5. **Application Materials:** The completed Tentative Parcel Map Application materials.
- 6. **Title Report:** A preliminary title report, with an effective date of no more than one hundred twenty (120) days of the submittal date, by a title company which provides the following information:
 - Name and address of property owners.
 - Legal description of property.
 - Description of all easements and/or deed restrictions.
 - Description of all liens against property.
 - Any covenants, conditions and restrictions (CC&Rs) that apply.

Submit Title Report with "Original Packet" only. You may be requested to provide additional copies, but do not include Title Report in other copies of the packet.

	COL	лсз	, but do not motified report in other copies of the packet.
7.			pment Plan Specifications: (If the requirement is "Not Applicable," please check the boxing the requirement.)
		a.	Map to be drawn using engineering scales (e.g. scale 1" = 100', 1" = 200', or 1" = 500' unless a prior approval is granted by the County Surveyor) showing all streets and ingress/egress to the property and must meet NRS standards as specified in NRS 278.466.
		b.	Property boundary lines, distances and bearings.
		C.	Contours at five (5) foot intervals or two (2) foot intervals where, in the opinion of the County Engineer, topography is a major factor in the development.
		d.	The cross sections of all right-of-ways, streets, alleys or private access ways within the proposed development, proposed name and approximate grade of each, and approximate radius of all curves and diameter of each cul-de-sac.
		e.	The width and approximate location of all existing or proposed easements, whether public or private, for roads, drainage, sewers, irrigation, or public utility purposes.
		f.	If any portion of the land within the boundary of the development is subject to inundation or storm water overflow, as shown on the adopted Federal Emergency Management Agency's

Flood Boundary and Floodway Maps, that fact and the land so affected shall be clearly

g. The location and outline to scale of each existing building or structure that is not to be moved in the development. h. Existing roads, trails or rights-of-way within the development shall be designated on the map. i. Vicinity map showing the proposed development in relation to the surrounding area. j. Date, north arrow, scale, and number of each sheet in relation to the total number of sheets. k. Location of snow storage areas sufficient to handle snow removed from public and private streets, if applicable. l. All known areas of potential hazard including, but not limited to, earth slide areas, avalanche areas or otherwise hazardous slopes, shall be clearly designated on the map. Additionally, active fault lines (post-Holocene) shall be delineated on the map. 8. Street Names: A completed "Request to Reserve New Street Name(s)" form (included in application packet). Please print all street names on the Tentative Map. Note whether they are existing or proposed. 9. Packets: Four (4) packet must be labeled "Original" and contain a signed and notarized Owner Affidavit. Each packet shall include an 8.5" x 11" reduction of any large format sheets included in the application. These materials must be readable. Labeling on these reproductions should be no smaller than 8 point on the 8½ x 11" display. Each packet shall include: one (1) 8.5" x 11" reduction of any applicable site plan, development plan, and/or application map. Large format sheets included in the included in a slide pocket(s). Any specialized reports identified above shall be included as attachments or appendices and be annotated as such. Notes: (i) Application and map submittals must comply with all specific criteria as established in the Washoe County Development Code and/or the Nevada Revised Statutes. (ii) Based on the specific nature of the development request, Washoe County reserves the right to specify additional submittal packets, additional information and/or specialized studies to clarify the potential impacts and potential condition					on the map by a prominent note on each sheet, as well as width and direction of flow water course within the boundaries of the development.
 i. Vicinity map showing the proposed development in relation to the surrounding area. j. Date, north arrow, scale, and number of each sheet in relation to the total number of sheets. k. Location of snow storage areas sufficient to handle snow removed from public and private streets, if applicable. l. All known areas of potential hazard including, but not limited to, earth slide areas, avalanche areas or otherwise hazardous slopes, shall be clearly designated on the map. Additionally, active fault lines (post-Holocene) shall be delineated on the map. 8. Street Names: A completed "Request to Reserve New Street Name(s)" form (included in application packet). Please print all street names on the Tentative Map. Note whether they are existing or proposed. 9. Packets: Four (4) packets and flash drive or DVD - any digital documents need to have a resolution of 300 dpi. One (1) packet must be labeled "Original" and contain a signed and notarized Owner Affidavit. Each packet shall include an 8.5" x 11" reduction of any large format sheets included in the application. These materials must be readable, Labeling on these reproductions should be no smaller than 8 point on the 8½ x 11" display. Each packet shall include: one (1) 8.5" x 11" reduction of any applicable site plan, development plan, and/or application map. Large format sheets should be included in a slide pocket(s). Any specialized reports identified above shall be included as attachments or appendices and be annotated as such. Notes: (i) Application and map submittals must comply with all specific criteria as established in the Washoe County Development Code and/or the Nevada Revised Statutes. (ii) Based on the specific nature of the development request, Washoe County reserves the right to specify additional submittal packets, additional information and/or specialized studies to clarify the potential impacts and potential conditions of development to minimize)	g.		
 j. Date, north arrow, scale, and number of each sheet in relation to the total number of sheets. k. Location of snow storage areas sufficient to handle snow removed from public and private streets, if applicable. l. All known areas of potential hazard including, but not limited to, earth slide areas, avalanche areas or otherwise hazardous slopes, shall be clearly designated on the map. Additionally, active fault lines (post-Holocene) shall be delineated on the map. 8. Street Names: A completed "Request to Reserve New Street Name(s)" form (included in application packet). Please print all street names on the Tentative Map. Note whether they are existing or proposed. 9. Packets: Four (4) packets and flash drive or DVD - any digital documents need to have a resolution of 300 dpi. One (1) packet must be labeled "Original" and contain a signed and notarized Owner Affidavit. Each packet shall include an 8.5" x 11" reduction of any large format sheets included in the application. These materials must be readable, Labeling on these reproductions should be no smaller than 8 point on the 8½ x 11" display. Each packet shall include: one (1) 8.5" x 11" reduction of any applicable site plan, development plan, and/or application map. Large format sheets should be included in a slide pocket(s). Any specialized reports identified above shall be included as attachments or appendices and be annotated as such. Notes: (i) Application and map submittals must comply with all specific criteria as established in the Washoe County Development Code and/or the Nevada Revised Statutes. (ii) Based on the specific nature of the development request, Washoe County reserves the right to specify additional submittal packets, additional information and/or specialized studies to clarify the potential impacts and potential conditions of development to minimize or mitigate impacts resulting from the project. No application shall be processed until the inform)	h.	Existing	g roads, trails or rights-of-way within the development shall be designated on the map.
 k. Location of snow storage areas sufficient to handle snow removed from public and private streets, if applicable. I. All known areas of potential hazard including, but not limited to, earth slide areas, avalanche areas or otherwise hazardous slopes, shall be clearly designated on the map. Additionally, active fault lines (post-Holocene) shall be delineated on the map. 8. Street Names: A completed "Request to Reserve New Street Name(s)" form (included in application packet). Please print all street names on the Tentative Map. Note whether they are existing or proposed. 9. Packets: Four (4) packets and flash drive or DVD - any digital documents need to have a resolution of 300 dpi. One (1) packet must be labeled "Original" and contain a signed and notarized Owner Affidavit. Each packet shall include an 8.5" x 11" reduction of any large format sheets included in the application. These materials must be readable. Labeling on these reproductions should be no smaller than 8 point on the 8½ x 11" display. Each packet shall include: one (1) 8.5" x 11" reduction of any applicable is the plan, development plan, and/or application map. Large format sheets should be included in a slide pocket(s). Any specialized reports identified above shall be included as attachments or appendices and be annotated as such. Notes: (i) Application and map submittals must comply with all specific criteria as established in the Washoe County Development Code and/or the Nevada Revised Statutes. (ii) Based on the specific nature of the development request, Washoe County reserves the right to specify additional submittal packets, additional information and/or specialized studies to clarify the potential impacts and potential conditions of development to minimize or mitigate impacts resulting from the project. No application shall be processed until the information necessary to review and evaluate the proposed project is deemed complete by the Director of Planning a) i	i.	Vicinity	map showing the proposed development in relation to the surrounding area.
streets, if applicable. I. All known areas of potential hazard including, but not limited to, earth slide areas, avalanche areas or otherwise hazardous slopes, shall be clearly designated on the map. Additionally, active fault lines (post-Holocene) shall be delineated on the map. 8. Street Names: A completed "Request to Reserve New Street Name(s)" form (included in application packet). Please print all street names on the Tentative Map. Note whether they are existing or proposed. 9. Packets: Four (4) packets and flash drive or DVD - any digital documents need to have a resolution of 300 dpi. One (1) packet must be labeled "Original" and contain a signed and notarized Owner Affidavit. Each packet shall include an 8.5" x 11" reduction of any large format sheets included in the application. These materials must be readable. Labeling on these reproductions should be no smaller than 8 point on the 8½ x 11" display. Each packet shall include: one (1) 8.5" x 11" reduction of any applicable is the plan, development plan, and/or application map. Large format sheets should be included in a slide pocket(s). Any specialized reports identified above shall be included as attachments or appendices and be annotated as such. Notes: (i) Application and map submittals must comply with all specific criteria as established in the Washoe County Development Code and/or the Nevada Revised Statutes. (ii) Based on the specific nature of the development request, Washoe County reserves the right to specify additional submittal packets, additional information and/or specialized studies to clarify the potential impacts and potential conditions of development to minimize or mitigate impacts resulting from the project. No application shall be processed until the information necessary to review and evaluate the proposed project is deemed complete by the Director of Planning and Building. (iii) All oversized maps and plans must be folded to a 9" x 12" size.)	j.	Date, n	orth arrow, scale, and number of each sheet in relation to the total number of sheets.
areas or otherwise hazardous slopes, shall be clearly designated on the map. Additionally, active fault lines (post-Holocene) shall be delineated on the map. 8. Street Names: A completed "Request to Reserve New Street Name(s)" form (included in application packet). Please print all street names on the Tentative Map. Note whether they are existing or proposed. 9. Packets: Four (4) packets and flash drive or DVD - any digital documents need to have a resolution of 300 dpi. One (1) packet must be labeled "Original" and contain a signed and notarized Owner Affidavit. Each packet shall include an 8.5" x 11" reduction of any large format sheets included in the application. These materials must be readable. Labeling on these reproductions should be no smaller than 8 point on the 8½ x 11" display. Each packet shall include: one 18.5" x 11" reduction of any applicable site plan, development plan, and/or application map. Large format sheets should be included in a slide pocket(s). Any specialized reports identified above shall be included as attachments or appendices and be annotated as such. (i) Application and map submittals must comply with all specific criteria as established in the Washoe County Development Code and/or the Nevada Revised Statutes. (ii) Based on the specific nature of the development request, Washoe County reserves the right to specify additional submittal packets, additional information and/or specialized studies to clarify the potential impacts and potential conditions of development to minimize or mitigate impacts resulting from the project. No application shall be processed until the information necessary to review and evaluate the proposed project is deemed complete by the Director of Planning and Building. (iii) All oversized maps and plans must be folded to a 9" x 12" size.)	k.		
 packet). Please print all street names on the Tentative Map. Note whether they are existing or proposed. 9. Packets: Four (4) packets and flash drive or DVD - any digital documents need to have a resolution of 300 dpi. One (1) packet must be labeled "Original" and contain a signed and notarized Owner Affidavit. Each packet shall include an 8.5" x 11" reduction of any large format sheets included in the application. These materials must be readable. Labeling on these reproductions should be no smaller than 8 point on the 8½ x 11" display. Each packet shall include: one (1) 8.5" x 11" reduction of any applicable site plan, development plan, and/or application map. Large format sheets should be included in a slide pocket(s). Any specialized reports identified above shall be included as attachments or appendices and be annotated as such. Notes: (i) Application and map submittals must comply with all specific criteria as established in the Washoe County Development Code and/or the Nevada Revised Statutes. (ii) Based on the specific nature of the development request, Washoe County reserves the right to specify additional submittal packets, additional information and/or specialized studies to clarify the potential impacts and potential conditions of development to minimize or mitigate impacts resulting from the project. No application shall be processed until the information necessary to review and evaluate the proposed project is deemed complete by the Director of Planning and Building. (iii) All oversized maps and plans must be folded to a 9" x 12" size. I hereby certify, to the best of my knowledge,, all information contained in this application is correct and meets all Washoe County Development Code requirements.)	l.	areas c	or otherwise hazardous slopes, shall be clearly designated on the map. Additionally,
of 300 dpi. One (1) packet must be labeled "Original" and contain a signed and notarized Owner Affidavit. Each packet shall include an 8.5" x 11" reduction of any large format sheets included in the application. These materials must be readable. Labeling on these reproductions should be no smaller than 8 point on the 8½ x 11" display. Each packet shall include: one (1) 8.5" x 11" reduction of any applicable site plan, development plan, and/or application map. Large format sheets should be included in a slide pocket(s). Any specialized reports identified above shall be included as attachments or appendices and be annotated as such. Notes: (i) Application and map submittals must comply with all specific criteria as established in the Washoe County Development Code and/or the Nevada Revised Statutes. (ii) Based on the specific nature of the development request, Washoe County reserves the right to specify additional submittal packets, additional information and/or specialized studies to clarify the potential impacts and potential conditions of development to minimize or mitigate impacts resulting from the project. No application shall be processed until the information necessary to review and evaluate the proposed project is deemed complete by the Director of Planning and Building. (iii) All oversized maps and plans must be folded to a 9" x 12" size.	p	ack	(et)	. Pleas	• • • • • • • • • • • • • • • • • • • •
the Washoe County Development Code and/or the Nevada Revised Statutes. (ii) Based on the specific nature of the development request, Washoe County reserves the right to specify additional submittal packets, additional information and/or specialized studies to clarify the potential impacts and potential conditions of development to minimize or mitigate impacts resulting from the project. No application shall be processed until the information necessary to review and evaluate the proposed project is deemed complete by the Director of Planning and Building. (iii) All oversized maps and plans must be folded to a 9" x 12" size. I hereby certify, to the best of my knowledge,, all information contained in this application is correct and meets all Washoe County Development Code requirements.	oʻ A a sı oʻ in	f 30 offid ppl ma f ar	00 lavii icat ller ny a ideo	dpi. Or t. Each tion. Tl than 8 p applicab d in a	ne (1) packet must be labeled "Original" and contain a signed and notarized Owner packet shall include an 8.5" x 11" reduction of any large format sheets included in the hese materials must be readable. Labeling on these reproductions should be no point on the 8½ x 11" display. Each packet shall include: one (1) 8.5" x 11" reduction le site plan, development plan, and/or application map. Large format sheets should be slide pocket(s). Any specialized reports identified above shall be included as
right to specify additional submittal packets, additional information and/or specialized studies to clarify the potential impacts and potential conditions of development to minimize or mitigate impacts resulting from the project. No application shall be processed until the information necessary to review and evaluate the proposed project is deemed complete by the Director of Planning and Building. (iii) All oversized maps and plans must be folded to a 9" x 12" size. I hereby certify, to the best of my knowledge,, all information contained in this application is correct and meets all Washoe County Development Code requirements.	Notes	S:			
I hereby certify, to the best of my knowledge,, all information contained in this application is correct and meets all Washoe County Development Code requirements.				ri, st m pi	ght to specify additional submittal packets, additional information and/or specialized tudies to clarify the potential impacts and potential conditions of development to ninimize or mitigate impacts resulting from the project. No application shall be rocessed until the information necessary to review and evaluate the proposed project
and meets all Washoe County Development Code requirements.				(iii) A	Il oversized maps and plans must be folded to a 9" x 12" size.
Professional Land Surveyor					
Professional Land Surveyor					
Professional Land Surveyor					Drofossianal Land Cumiquer
					Professional Land Surveyor

Parcel Map Waiver

Washoe County Code (WCC) Chapter 110, Article 606, Tentative Parcel Map, prescribes the requirements for and waiver of, parcel maps. A parcel map shall be required for all subdivisions, merger, and re-subdivision of existing lots, and common-interest communities consisting of four (4) or fewer units. The Parcel Map Review Committee shall approve, conditionally approve, or deny the tentative parcel map within sixty (60) days of the date that the application is determined to be complete. See WCC 110.606, for further information.

Development Application Submittal Requirements

- Fees: See Master Fee Schedule. Bring payment with your application to Community Services
 Department (CSD). Make check payable to Washoe County. There may also be a fee due the
 Engineering Department for Technical Plan Check.
- 2. **Development Application:** A completed Washoe County Development Application form.
- 3. **Owner Affidavit:** The Owner Affidavit must be signed and notarized by all owners of the property subject to the application request.
- 4. **Application Materials:** The completed Parcel Map Waiver Application materials.
- 5. **Title Report:** A preliminary title report, with an effective date of no more than one hundred twenty (120) days of the submittal date, by a title company which provides the following information:
 - Name and address of property owners.
 - Legal description of property.
 - Description of all easements and/or deed restrictions.
 - Description of all liens against property.
 - Any covenants, conditions and restrictions (CC&Rs) that apply.

Submit Title Report with "Original Packet" only. You may be requested to provide additional copies, but do not include Title Report in other copies of the packet.

- 6. Development Plan Specifications:
 - a. Record of Survey.
- 7. Packets: Four (4) packets and flash drive or DVD any digital documents need to have a resolution of 300 dpi. One (1) packet must be labeled "Original" and contain a signed and notarized Owner Affidavit. Each packet shall include one (1) 8.5" x 11" reduction of any applicable site plan, development plan, and/or application map. These materials must be readable. Labeling on these reproductions should be no smaller than 8 point on the 8½ x 11" display. Large format sheets should be included in a slide pocket(s). Any specialized reports identified above shall be included as attachments or appendices and be annotated as such.

Notes:

- (i) Application and map submittals must comply with all specific criteria as established in the Washoe County Development Code and/or the Nevada Revised Statutes.
- (ii) Appropriate map engineering and building architectural scales are subject to the approval of Planning and Building and/or Engineering and Capital Projects.
- (iii) All oversized maps and plans must be folded to a 9" x 12" size.
- (iv) Based on the specific nature of the development request, Washoe County reserves the right to specify additional submittal packets, additional information and/or specialized studies to clarify the potential impacts and potential conditions of development to minimize or mitigate impacts resulting from the project. No application shall be processed until the information necessary to review and evaluate the proposed project is deemed complete by the Director of Planning and Building.

Washoe County Development Application

Your entire application is a public record. If you have a concern about releasing personal information, please contact Planning and Building staff at 775.328.6100.

Project Information	\$	Staff Assigned Case No.:	
Project Name:			
Project Description:			
Project Address:			
Project Area (acres or square fe	et):		
Project Location (with point of re	eference to major cross	s streets AND area locator):	
Assessor's Parcel No.(s):	Parcel Acreage:	Assessor's Parcel No.(s):	Parcel Acreage:
Indicate any previous Washo Case No.(s).	pe County approva	s associated with this applica	tion:
Applicant Inf	ormation (attach	additional sheets if neces	sary)
Property Owner:		Professional Consultant:	
Name:		Name:	
Address:		Address:	
	Zip:		Zip:
Phone:	Fax:	Phone:	Fax:
Email:		Email:	
Cell:	Other:	Cell:	Other:
Contact Person:		Contact Person:	
Applicant/Developer:		Other Persons to be Contac	ted:
Name:		Name:	
Address:		Address:	
	Zip:		Zip:
Phone:	Fax:	Phone:	Fax:
Email:		Email:	
Cell:	Other:	Cell:	Other:
Contact Person:		Contact Person:	
	For Office	e Use Only	
Date Received:	Initial:	Planning Area:	
County Commission District:		Master Plan Designation(s):	
CAB(s):		Regulatory Zoning(s):	

Property Owner Affidavit

Applicant Name:	
The receipt of this application at the time of submittal do requirements of the Washoe County Development of applicable area plan, the applicable regulatory zoning, of be processed.	Code, the Washoe County Master Plan or the
STATE OF NEVADA)	
COUNTY OF WASHOE)	
I,	
(please print	name)
being duly sworn, depose and say that I am the own application as listed below and that the foregoing stainformation herewith submitted are in all respects compand belief. I understand that no assurance or guara Building. (A separate Affidavit must be provided by each	atements and answers herein contained and the lete, true, and correct to the best of my knowledge ntee can be given by members of Planning and
Assessor Parcel Number(s):	
Print	ed Name
	Signed
	Address
Subscribed and sworn to before me this day of	(Notary Stamp)
Notary Public in and for said county and state	
My commission expires:	
*Owner refers to the following: (Please mark appropriat Owner	e box.)
☐ Corporate Officer/Partner (Provide copy of reco	rd document indicating authority to sign.)
☐ Power of Attorney (Provide copy of Power of Att	
☐ Owner Agent (Provide notarized letter from prop	
☐ Property Agent (Provide copy of record docume	
☐ Letter from Government Agency with Stewardsh	

Tentative Parcel Map Application Supplemental Information (All required information may be separately attached)

1. V	Vhat is	the location (addre	ess or dista	ance a	and direction	on from nearest i	ntersection)?		
а	ı. Plea	ase list the followin	g:						
		APN of Parcel			Land Use	e Designation		Ex	sisting Acres
2. F	Please o	describe the existing	ng conditio	ns, st	ructures, a	nd uses located	at the site:		
3. V	Vhat are	e the proposed lot	standards	?					
_				Р	arcel 1	Parcel 2	Parcel 3		Parcel 4
F		osed Minimum Lo							
L	Prop	osed Minimum Lo	t wiath						
4. F	or parc	el with split zoning	g what is th					he ne	<u> </u>
г	D			Р	arcel 1	Parcel 2	Parcel 3		Parcel 4
F		osed Zoning Area osed Zoning Area							
L	гюр	Osed Zorling Area							
р	ublic re	e parcel or lot that eview of the parc s that are required	el map wi	II be	required.				
	☐ Ye	·			, 	No			
6. L	Jtilities:								
	a. Sew	ver Service							
	b. Elec	trical Service/Gen	erator						
	c. Wat	er Service							
	Please on ap:	describe the sour	ce of the v	vater	facilities n	ecessary to ser	ve the propos	sed t	entative parcel
а	. Wat	er System Type:							
		Individual wells							
		Private water	Provider	:					
		Public water	Provider	:					

	b.	Available	e:				
		☐ No)W	☐ 1-3 yea	rs	☐ 3-5 years	☐ 5+ years
	c.	Washoe	County Capita	al Improvement	s Program	project?	
		☐ Ye	es .			No	
8.	Wha	at sewer	services are n	necessary to acc	commodate	the proposed tentat	ive parcel map?
	a.	Sewage	System Type:	:			
		☐ Inc	dividual septic				
		☐ Pu	blic system	Provider:			
	b.	Available	e:				
		☐ No)W	☐ 1-3 yea	rs	☐ 3-5 years	☐ 5+ years
	c.	Washoe	County Capita	al Improvement	s Program	project?	
		☐ Ye	es			No	
							when creating new parcels.
	Plea	ase indicuired:	cate the type			ghts you have ava	when creating new parcels. ilable should dedication be
	Plea requ	ase indicuired: Permit#	cate the type			ghts you have ava	
	Plea requ a. b.	ase indicuired: Permit # Certifica	te #			ghts you have ava acre-feet per year acre-feet per year	
	Plea requ a. b.	ase indicuired: Permit#	te #			ghts you have ava	
	a. b. c.	Permit # Certifica Surface Other, #	te # Claim #	and quantity	of water ri	acre-feet per year ineer in the Division	
10.	a. b. c. d. a.	Permit # Certifica Surface Other, # Title of t Department	te # Claim # those rights (an ent of Conserverty contains impact the piece of the type	and quantity of the vation and Natural in wetlands?	State Engural Resource	acre-feet per year ineer in the Division ces):	ilable should dedication be
10.	a. b. c. d. a.	Permit # Certifica Surface Other, # Title of t Department	te # Claim # those rights (an ent of Conservation of Conserva	and quantity of as filed with the vation and Natural vation and Natural vation wetlands? Toposal will have a corps of a c	State Engural Resource (If yes, plee on the ways of Engineers)	acre-feet per year ineer in the Division ces):	ilable should dedication be define the should dedication be defined the should dedication be dedicated by dedicated by dedication be dedicated by dedicated
10.	a. b. c. d. a. Doe des perr	Permit # Certifica Surface Other, # Title of to Departm es the process the process the process the process the process proper, and this	te # Claim # those rights (and the property contains impact the product of the p	and quantity of as filed with the vation and Natural in wetlands? Troposal will have a copes or hillsides	State Engural Resource (If yes, plete on the work of Engineers of Separate states of Sepa	acre-feet per year ineer in the Division ces): ease attach a prelimetlands. Impacts to s.) set of attachments ar	ilable should dedication be define the should dedication be defined the should dedication be dedicated by dedicated by dedication be dedicated by dedicated

12.	subje Hydr	ect to a	valar Resou	nches, irce as	eologic hazards such as active faults; hillside or mountainous areas; is it landslides, or flash floods; is it near a water body, stream, Significant defined in Article 418, or riparian area such as the Truckee River, and/or an arge
		Yes		No	If yes, include a separate set of attachments and maps.
13.	Cou		elopm		map involve common open space as defined in Article 408 of the Washoe de? (If so, please identify all proposed non-residential uses and all the open
		Yes		No	If yes, include a separate set of attachments and maps.
14.					osed, will the community be gated? If so, is a public trail system easement division?
15.					policies of the adopted area plan in which the project is located that require policies and how does the project comply.
		Yes		No	If yes, include a separate set of attachments and maps.
16.					area plan modifiers in the Development Code in which the project is located If so, which modifiers and how does the project comply?
17.					article 418, Significant Hydrologic Resources? If yes, please address Special ithin Section 110.418.30 in a separate attachment.
		Yes		No	If yes, include a separate set of attachments and maps.
(1) bui imp cul yar per pro roa dra	Distuict Disturbing Disturbing Properties Disturbing Di	urbed a s and d and pards of be exceeds of design	rea e lands laced earth cavat hen s any n pla ot dis	exceeding caping as file as fi	Grading ing additional questions if the project anticipates grading that involves: ng twenty-five thousand (25,000) square feet not covered by streets, g; (2) More than one thousand (1,000) cubic yards of earth to be I in a special flood hazard area; (3) More than five thousand (5,000) imported and placed as fill; (4) More than one thousand (1,000) cubic ether or not the earth will be exported from the property; or (5) If a re will be established over four and one-half (4.5) feet high. If your e above criteria, you shall either provide a preliminary grading and review OR if these criteria are exceeded with the final construction I at the Tentative Parcel Map Application, you shall be required to apply grading and you will be delayed up to three months, if approved.
					material are you proposing to excavate on site?
10.	How	many c	ubic y	yarus oi	material are you proposing to excavate on site?

How many cubic yards of material are you exporting or importing? If exporting of material is anticipated, where will the material be sent? If the disposal site is within unincorporated Washoe County, what measures will be taken for erosion control and revegetation at the site? If none, how are you balancing the work on-site?
Can the disturbed area be seen from off-site? If yes, from which directions, and which properties or roadways? What measures will be taken to mitigate their impacts?
What is the slope (Horizontal/Vertical) of the cut and fill areas proposed to be? What methods will be used to prevent erosion until the revegetation is established?
Are you planning any berms and, if so, how tall is the berm at its highest? How will it be stabilized and/or revegetated?
Are retaining walls going to be required? If so, how high will the walls be, will there be multiple walls with intervening terracing, and what is the wall construction (i.e. rockery, concrete, timber, manufactured block)? How will the visual impacts be mitigated?
Will the grading proposed require removal of any trees? If so, what species, how many, and of what size?
What type of revegetation seed mix are you planning to use and how many pounds per acre do you intend to broadcast? Will you use mulch and, if so, what type?

	riow are you providin	ng temporary irrigation to the disturbed area?	
27.	Have you reviewed th	he revegetation plan with the Washoe Storey Conservation District?	If ves have
-7.	you incorporated their	ir suggestions?	ii yos, navo
28.	Surveyor:		
28.	Surveyor:		
28.	-		
28.	Name		
28.	Name Address		
28.	Name Address Phone		
28.	Name Address Phone Cell		

Parcel Map Waiver Application Supplemental Information (All required information may be separately attached)

1.	Ide	ntify the publ	ic agency or utility fo	r which the parce	el is being create	ed:	
	a.	If a utility, is	it Public Utility Comr	mission (PUC) re	gulated?		
		☐ Yes			No		
2.	Wh	nat is the loca	tion (address or dista	ance and directio	n from nearest i	ntersection)?	
			(
	a.	Please list th	he following:				
		APN	of Parcel	Land U	se Designation	E	Existing Acres
3.	Ple	ase describe	:				
	a.	The existing	conditions and uses	s located at the s	ite:		
	b.		conditions and uses	s in the vicinity to	the north, south	, east and west	(i.e. vacant land,
		North					
		South					
		East					
		West					
4.	Wh	nat are the pro	oposed lot standards	?			
				Parcel 1	Parcel 2	Parcel 3	Parcel 4
			nimum Lot Area				
		Proposed Mi	inimum Lot Width				
5.	Uti	lities:					
	a.	Sewer Servi	ice				
	b.	Electrical Se	ervice/Generator				
	C.	Water Servi	ce				

Individual wells Private water Provider: Public water Provider: Public water Provider: Now 1-3 years 3-5 years 5+ years		a.	Water System Type:				
Delic water Provider: Delic water Provider: Delic Now			☐ Individual wells				
b. Available: Now			□ Private water	Provider:			
C. If a public facility is proposed and is currently not listed in the Washoe County Capital Improvements Program and not available, please describe the funding mechanism for ensuring availability of water service: 7. What is the nature and timing of sewer services necessary to accommodate the proposed waiver? a. Sewage System Type: Individual septic			□ Public water	Provider:			
c. If a public facility is proposed and is currently not listed in the Washoe County Capital Improvements Program and not available, please describe the funding mechanism for ensuring availability of water service:		b.	Available:				
Improvements Program and not available, please describe the funding mechanism for ensuring availability of water service:			□ Now	☐ 1-3 year	rs	☐ 3-5 years	☐ 5+ years
a. Sewage System Type: Individual septic		C.	Improvements Progra	m and not avail			
□ Individual septic □ Public system Provider: □ Now □ 1-3 years □ 3-5 years □ 5+ years c. Washoe County Capital Improvements Program project? □ Yes □ No d. If a public facility is proposed and is currently not listed in the Washoe County Capital Improvements Program and not available, please describe the funding mechanism for ensuring availability of sewer service. If a private system is proposed, please describe the system and the recommended location(s) for the proposed facility: 8. Please describe whether any of the following natural resources are related to the proposed waiver: a. Property located in the FEMA 100-year floodplain? □ Yes □ No Explanation: b. Does property contain wetlands? (If yes, please attach a preliminary delineation map and describe the impact the proposal will have on the wetlands. Impacts to the wetlands may require a permit issued from the U.S. Army Corps of Engineers.)	7.				vices nece	essary to accommodate t	he proposed waiver?
Describe the impact the proposal will have on the wetlands. Impacts to the wetlands may require a permit issued from the U.S. Army Corps of Engineers.) Described Provider: De							
b. Available: Now			•	Providor:			
□ Now □ 1-3 years □ 3-5 years □ 5+ years c. Washoe County Capital Improvements Program project? □ Yes □ No d. If a public facility is proposed and is currently not listed in the Washoe County Capital Improvements Program and not available, please describe the funding mechanism for ensuring availability of sewer service. If a private system is proposed, please describe the system and the recommended location(s) for the proposed facility: 8. Please describe whether any of the following natural resources are related to the proposed waiver: a. Property located in the FEMA 100-year floodplain? □ Yes □ No Explanation: b. Does property contain wetlands? (If yes, please attach a preliminary delineation map and describe the impact the proposal will have on the wetlands. Impacts to the wetlands may require a permit issued from the U.S. Army Corps of Engineers.)			□ Public system	Provider.			
c. Washoe County Capital Improvements Program project? Yes		b.				1	1
d. If a public facility is proposed and is currently not listed in the Washoe County Capital Improvements Program and not available, please describe the funding mechanism for ensuring availability of sewer service. If a private system is proposed, please describe the system and the recommended location(s) for the proposed facility: 8. Please describe whether any of the following natural resources are related to the proposed waiver: a. Property located in the FEMA 100-year floodplain? □ Yes □ No Explanation: b. Does property contain wetlands? (If yes, please attach a preliminary delineation map and describe the impact the proposal will have on the wetlands. Impacts to the wetlands may require a permit issued from the U.S. Army Corps of Engineers.)			□ Now	☐ 1-3 year	rs	☐ 3-5 years	☐ 5+ years
d. If a public facility is proposed and is currently not listed in the Washoe County Capital Improvements Program and not available, please describe the funding mechanism for ensuring availability of sewer service. If a private system is proposed, please describe the system and the recommended location(s) for the proposed facility: 8. Please describe whether any of the following natural resources are related to the proposed waiver: a. Property located in the FEMA 100-year floodplain? □ Yes □ No Explanation: b. Does property contain wetlands? (If yes, please attach a preliminary delineation map and describe the impact the proposal will have on the wetlands. Impacts to the wetlands may require a permit issued from the U.S. Army Corps of Engineers.)		C.	Washoe County Capit	al Improvements	s Program	project?	
Improvements Program and not available, please describe the funding mechanism for ensuring availability of sewer service. If a private system is proposed, please describe the system and the recommended location(s) for the proposed facility: 8. Please describe whether any of the following natural resources are related to the proposed waiver: a. Property located in the FEMA 100-year floodplain? Pres No Explanation: b. Does property contain wetlands? (If yes, please attach a preliminary delineation map and describe the impact the proposal will have on the wetlands. Impacts to the wetlands may require a permit issued from the U.S. Army Corps of Engineers.)			☐ Yes			No	
a. Property located in the FEMA 100-year floodplain? Yes No Explanation: b. Does property contain wetlands? (If yes, please attach a preliminary delineation map and describe the impact the proposal will have on the wetlands. Impacts to the wetlands may require a permit issued from the U.S. Army Corps of Engineers.)		d.	Improvements Progra availability of sewer se	m and not avail ervice. If a priva	able, plea ite system	se describe the funding is proposed, please des	mechanism for ensuring
a. Property located in the FEMA 100-year floodplain? Yes No Explanation: b. Does property contain wetlands? (If yes, please attach a preliminary delineation map and describe the impact the proposal will have on the wetlands. Impacts to the wetlands may require a permit issued from the U.S. Army Corps of Engineers.)							
 Yes No Explanation: b. Does property contain wetlands? (If yes, please attach a preliminary delineation map and describe the impact the proposal will have on the wetlands. Impacts to the wetlands may require a permit issued from the U.S. Army Corps of Engineers.) 	8.	Plea	ase describe whether a	any of the followi	ng natural	resources are related to	the proposed waiver:
b. Does property contain wetlands? (If yes, please attach a preliminary delineation map and describe the impact the proposal will have on the wetlands. Impacts to the wetlands may require a permit issued from the U.S. Army Corps of Engineers.)		a.	Property located in the	e FEMA 100-yea	ır floodplai	n?	
b. Does property contain wetlands? (If yes, please attach a preliminary delineation map and describe the impact the proposal will have on the wetlands. Impacts to the wetlands may require a permit issued from the U.S. Army Corps of Engineers.)			☐ Yes			l No	
describe the impact the proposal will have on the wetlands. Impacts to the wetlands may require a permit issued from the U.S. Army Corps of Engineers.)			Explanation:				
describe the impact the proposal will have on the wetlands. Impacts to the wetlands may require a permit issued from the U.S. Army Corps of Engineers.)							
☐ Yes ☐ No		b.	describe the impact th	e proposal will h	nave on th	e wetlands. Impacts to t	
			☐ Yes			No	

6. Please describe the source and timing of the water facilities necessary to serve the proposed waiver.

		Explanation:			
	C.	yes, and this is	•	ng th	es of 15 percent and/or significant ridgelines? (If his property, Article 424, Hillside Development of c.)
		☐ Yes, the H	fillside Ordinance applies.		No, it does not.
		Explanation:			
9.	Sur	veyor:			
	N	ame			
	Α	ddress			
	Р	hone			
	F	ax			
	Ν	evada PLS #			

MASTER STORM WATER INSPECTION FEE SCHEDULE (Article 421) Inspection of Storm Water Quality Controls

INSPECTION FEES	
CHARGES FOR PROJECT DURATION AND/OR LOCATION (See Note 9)	CHARGES PER ACRE
0 - 6 Months Construction	\$30
7 - 12 Months Construction	09\$
13 - 18 Months Construction	06\$
19 - 24 Months Construction	\$120
Over 24 Months Construction	\$190
Project within 1,000 feet of a FEMA Flood Zone A, AO, or AE	Additional \$30
Projects of less than one acre but are deemed sensitive/permitted by NDEP	Additional \$30
ADMINISTRATIVE SERVICE FEE (See Note 9)	FOR EACH APPLICATION
Per Site	\$30

no regional technology fees (RTF) are charged. The RTF will be added once the application is available through the Platform (Accela). actions within its authority. This application is not currently available through the Regional License and Permit Platform (Accela), so installation of the storm water controls. Payment of the double fee shall not preclude the County from taking any other enforcement NOTE 9: The above listed fees shall be doubled if the construction activity is commenced prior to the issuance of the required permit and/or

In accordance with Nevada Revised Statutes, application fees must be deposited the day of receipt.